∡ ono on on conndd⊡pono p⊔onndoo con⊔ o∡ o.

PD	Polling Stat	on and Address:	Persons entitled to vote at that station
CBG	22 / CBG Bui	Birchfield Community School (Trinity House Iding,), Trinity Road, B6 6AJ	1 to 2455
СВН	23 / CBH B20	Church of God (Universal), Wenlock Road, 3HR	1 to 1399
СВН	24 / CBH B20	Church of God (Universal), Wenlock Road, 3HR	1400 to 2932
CBI		terbury Cross Primary School, Canterbury Road,	1 to 2000
CCA	26 / CCA Sta	Woodgate Primary School (Change of Polling tion Venue), Trimpley Road, B32 3PN	1 to 1476
CCB	27 / CCB B32	Woodgate Primary School, Trimpley Road,	1 to 1812
CCC	28 / CCC	Kitwell Primary School (Main School	1 to 1076

CCC 28 / CCC Kitwell Primary School (Main School entrance,), Wychbury Road, B32 4DL

d. dn dy y

c on c

Coznc oz

COL ZLI

B M N +AM

B BB

M⊔v_o⊔ oc Au .⊌nn c⊔

d. dn dy y

c on c

Coznc oz

COJ ZU

B M N AM

B BB

Мым-он ос Ал ыпп сы

и on o on on conndd $\underline{\text{cup}}$ on o puon n do o c on $\underline{\text{up}}$ o.

PD	Polling Station and Address:	Persons entitled to vote at that station
CGI	85 / CGI Woodthorpe Junior and Infant School, Greenwood Close, B14 6ET	1619 to 3051
CGJ	86 / CGJ Wars	·

d. dn dy y

c on c

Coznc oz

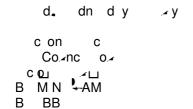
COJ ZLJ

B M N +AM

B BB



WEST MIDLANDS POLICE AREA



М⊔√о⊔ ос Ал ы́пп с⊔

 $_{\star}$ on o on on conndd $_{\Omega}$ p on o phonndoo conh $_{0\star}$ o.

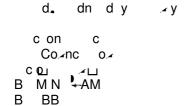
PD	Polling Station and Address:	Persons entitled to vote at that station
CMC	148 / CMC Hodge Hill Primary (entrance Bromford Road or), Twycross Grove, B36 8LD	1515 to 3250
CMD	149 / CMD Firs and Bromford Community Centre, Cameronian Croft, B36 8UB	1 to 2130
CME	150 / CME Firs Primary School, Dreghorn Road, B36 8LL	1 to 2088
CMF	151 / CMF Heathlands Primary School (entrance Ashville Avenue or), Heath Way, B34 6NB	1 to 1950
CMG	152 / CMG Colebourne Primary School, Stechford Road, B34 6BJ	1 to 2406
СМН	153 / CMH Beaufort Sports & Social Club, 89 Coleshill Road, B36 8DX	1 to 1601
CNA	154 / CNA Wychall Primary School (Infant section), Middle Field Road, B31 3EH	1 to 1293
CNB	155 / CNB Fairway Primary School, Muirfield Gardens, B38 8XG	1 to 1468
CNC	156 / CNC West Heath Primary School, Rednal Road, B38 8HU	1 to 2076
CND	157 / CND Hawkesley Church Pastoral Centre, Old Portway, B38 9RG	1 to 2523
CNE	158 / CNE ARK Rose Primary Academy, Tees Grove, B38 9DH	1 to 1318
CNE	159 / CNE ARK Rose Primary Academy, Tees Grove, B38 9DH	1319 to 2592
CNF	160 / CNF St. Paul's Catholic Primary School, Sisefield Road, B38 9JB	1 to 875
CNG	161 / CNG St. Paul's Catholic Primary School (Change of Polling Station Venue), Sisefield Road, B38 9JB	1 to 1337
CNH	162 / CNH Kings Norton Primary (JI) School, Pershore Road South, B30 3EU	1 to 1580
CNH	163 / CNH Kings Norton Primary (JI) School, Pershore Road South, B30 3EU	1581 to 3211
CNI	164 / CNI West Heath Community Centre (Change of Polling Station Venue), Condover Road, B31 3QY	1 to 1484
COA	165 / COA Kingstanding Methodist Church, King's Road, B44 0TF	1 to 1236
COA	166 / COA Kingstanding Methodist Church, King's Road, B44 0TF	1238 to 2631
СОВ	167 / COB Twickenham Primary School (Change of Polling Station Venue), Twickenham Road, B44 0NR	1 to 1377
СОВ	168 / COB Twickenham Primary School (Change of Polling Station Venue), Twickenham Road, B44 0NR	1379 to 2606

d₄ dn d y ∡y

M∟v₂o∟ oc Al ⊬nn c∟

C ON C CO-NC OA C OU AU B M N AM B BB

ightarrow on on conndd $_{\square}$ pono $_{\square}$ on ndo $_{\square}$ on



M∟v-o∟ oc Al ⊬nn c⊔

d. dn dy y

c on c

Coznc oz

COJ ZU

B M N AM

B BB

Мым-он ос Ал ыпп сы

Birmingham City Council

WEST MIDLANDS POLICE AREA - Thursday, 21st August 2014

∡ ono on on conndd⊆pono p⊔onndoo con⊔o∡ o.

PD	Polling Stati	on and Address:	Persons entitled to vote at that station
CZA	295 / CZA Pen	Brownmead Junior and Infant School, croft Road, B34 6SS	1 to 1601
CZB	296 / CZB Pen	Brownmead Junior and Infant School, croft Road, B34 6SS	1 to 1990
CZC	297 / CZC Roa	Audley Primary School (Infants), Audley d, B33 9HY	1 to 1422
CZD	298 / CZD Edd	Lea Forest Primary Academy (entrance ish Road or), Hurstcroft Road, B33 9RD	1 to 2009
CZE	299 / CZE Roa	Kitts Green Evangelical Church, Kitts Green d, Birmingham, B33 9SB	1 to 1670
CZF	300 / CZF Roa	Shirestone Community School, Shirestone d, B33 0DH	1 to 2169

CZG 301 / CZG

d. dn dy y

c on c

Coznc oz

COL ZLI

B M N +AM

B BB

M∟v.o∟ oc Al .enn c⊔

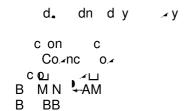
Birmingham City Council

WEST MIDLANDS POLICE AREA - Thursday, 21st August 2014

ு ono on on connddcipono pionndoo con

PD Polling Station and Address: Persons entitled to vote at that station

DBB 316 / DBB





	venue, moseley noau, DTZ 3DA	
DDB	338 / DDB Balsall Heath Library (Change of Polling Station Venue), Moseley Road, B12 9BX	1 to 944
DDC	339 / DDC Clifton Primary School (Nursery Unit) (entrance via), St Pauls Road, B12 8LY	1 to 2143
DDD	340 / DDD Anderton Park Primary School - Mobile Class Room (Access via gate next to children's centre), Dennis Road, B12 8BL	1 to 1235
DDE	341 / DDE Congregational Church Hall, Ladypool Road, B12 8JS	1 to 1377
DDF	342 / DDF Ladypool Primary School, Stratford Road, B11	1 to 1906
DDG	343 / DDG Montgomery Primary School (Nursery Unit via), White Road, B11 1EH	1 to 2125
DDH	344 / DDH Conway Primary School (Red Building), Conway Road, B11 1NS	1 to 2139
DDI	345 / DDI Sparkhill Methodist Church, 40-46 Warwick Road, B11 4QU	1 to 2284
DDJ	346 / DDJ Jakeman Nursery School, Jakeman Road, B12 9NX	1 to 1130
DDJ	347 / DDJ Jakeman Nursery School, Jakeman Road, B12 9NX	1131 to 2859
DEA	348 / DEA St. John's Church Hall, Crowther Room (Entrance via), Shakespeare Street, B11 4RU	1 to 1278
DEA	349 / DEA St. John's Church Hall, Crowther Room (Entrance via), Shakespeare Street, B11 4RU	1279 to 2921
DEB	350 / DEB St. John's CE Primary & Nursery School, Stratford Road, B11 4EA	10 to 1301
DEB	351 / DEB St. John's CE Primary & Nursery School, Stratford Road, B11 4EA	1302 to 2606
DEC	352 / DEC English Martyrs' Catholic Primary School (entrance Stratford Road), Evelyn Road, B11 3JW	1 to 1324
8 DED 996 3.	99 853 ré DED .99 3.9 Engal (E) Mark rés (E) Bailt a fhor (F) duit ann se fhoirt (E) (E) 729	19 61284F141688 499609S&18 95 07(G)+3181 25 6
	(Change of Polling Station Venue - entrance Stratford Road), Evelyn Road, B11 3JW	
REE	254 / DEE	

DEE 354 / DEE

d. dn d y ∠y

M⊔v_o⊔ oc Au .eunn c⊔

C ON C CO-NC OA C OU AU B M N AM B BB

d. dn dy y c on c Coznc oz c Ou juli Мыч-он ос Алыпп сы

d. dn dy .y

M∟v.ou oc Au ±unn c⊔

d. dn dy y

c on c

Coznc oz

COJ ZU

B M N AM

B BB

Мым-он ос Ал ыпп сы

Birmingham City Council

WEST MIDLANDS POLICE AREA - Thursday, 21st August 2014

∡ ono on on conndd⊆pono p⊔onndoo con⊔o∡ o.

PD	Polling Station and Address:	Persons entitled to vote at that station
DMF	442 / DMF Sladefield Infant School (Change of Polling Station Venue), Bamville Road, B8 2TJ	1 to 1998
DMG	443 / DMG St. Cuthbert's Catholic Primary School, Gumbleberrys Close, B8 2PS	1 to 1027

DMH 444 / DMH Saltley Baptist Church Hall, George Arthur Road, B8 ILN

